Final General Reevaluation Report and Environmental Impact Statement

on

Hurricane Protection and Beach Erosion Control

WEST ONSLOW BEACH AND NEW RIVER INLET (TOPSAIL BEACH), NORTH CAROLINA

 ${\bf Appendix}\;{\bf A}$

Project Maps

Appendix A

Project Maps

Page A-2	Figure A-1	Environmental Planning Considerations
Page A-3	Figure A-2	Wetlands
Page A-4	Figure A-3	Primary Nursery Areas
Page A-5	Figure A-4	Shellfishing Closures
Page A-6	Figure A-5	Water Quality Classification
Page A-7	Figure A-6	Borrow Areas
Page A-8	Figure A-7	Selected Plan
Page A-9	Figure A-8, 1 of 7	Plan Details, Reaches 1-3
Page A-10	Figure A-8, 2 of 7	Plan Details, Reaches 4-7
Page A-11	Figure A-8, 3 of 7	Plan Details, Reaches 8-11
Page A-12	Figure A-8, 4 of 7	Plan Details, Reaches 12-16
Page A-13	Figure A-8, 5 of 7	Plan Details, Reaches 17-20
Page A-14	Figure A-8, 6 of 7	Plan Details, Reaches 21-24
Page A-15	Figure A-8, 7 of 7	Plan Details, Reaches 25-28

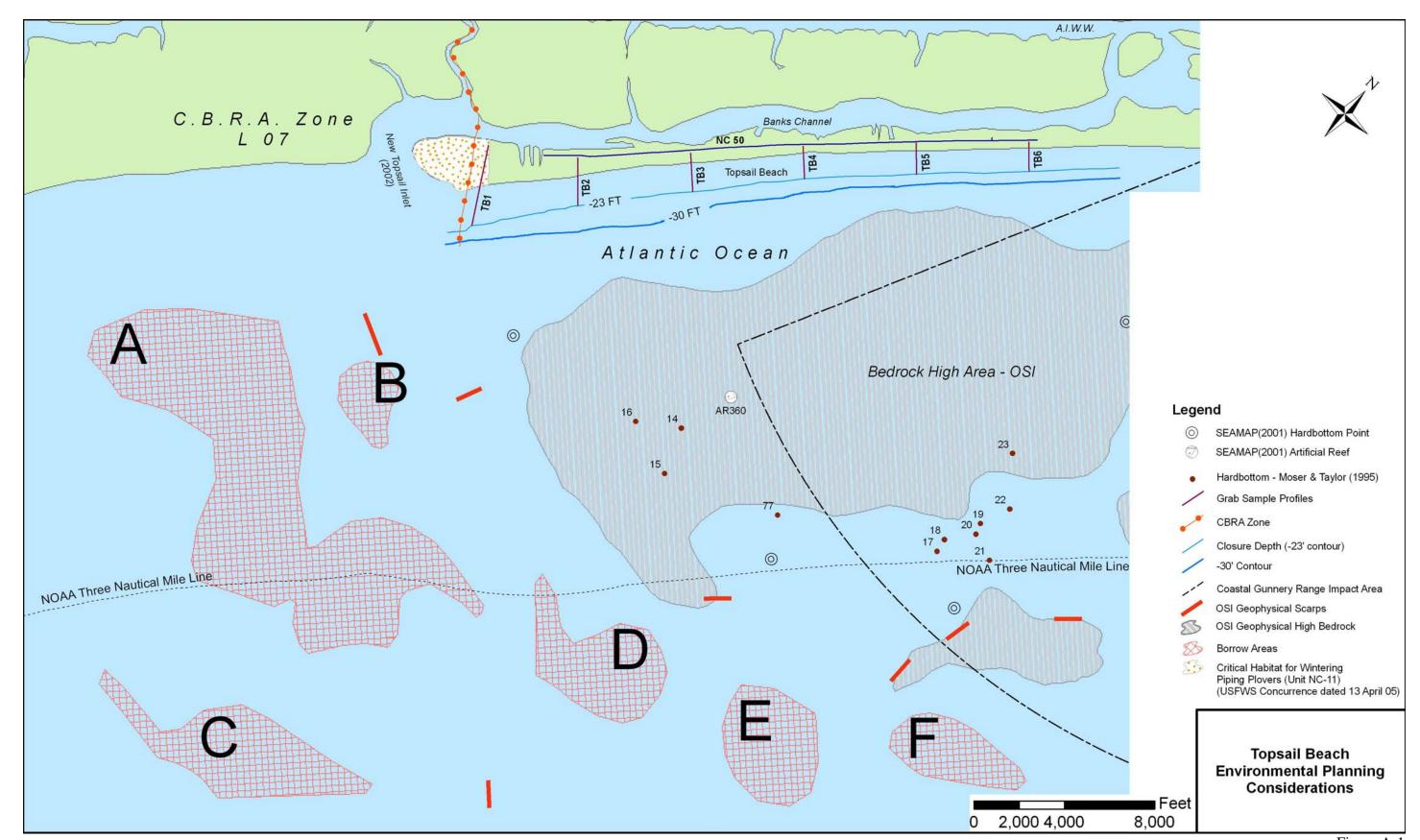


Figure A-1



Figure A-2, Wetlands

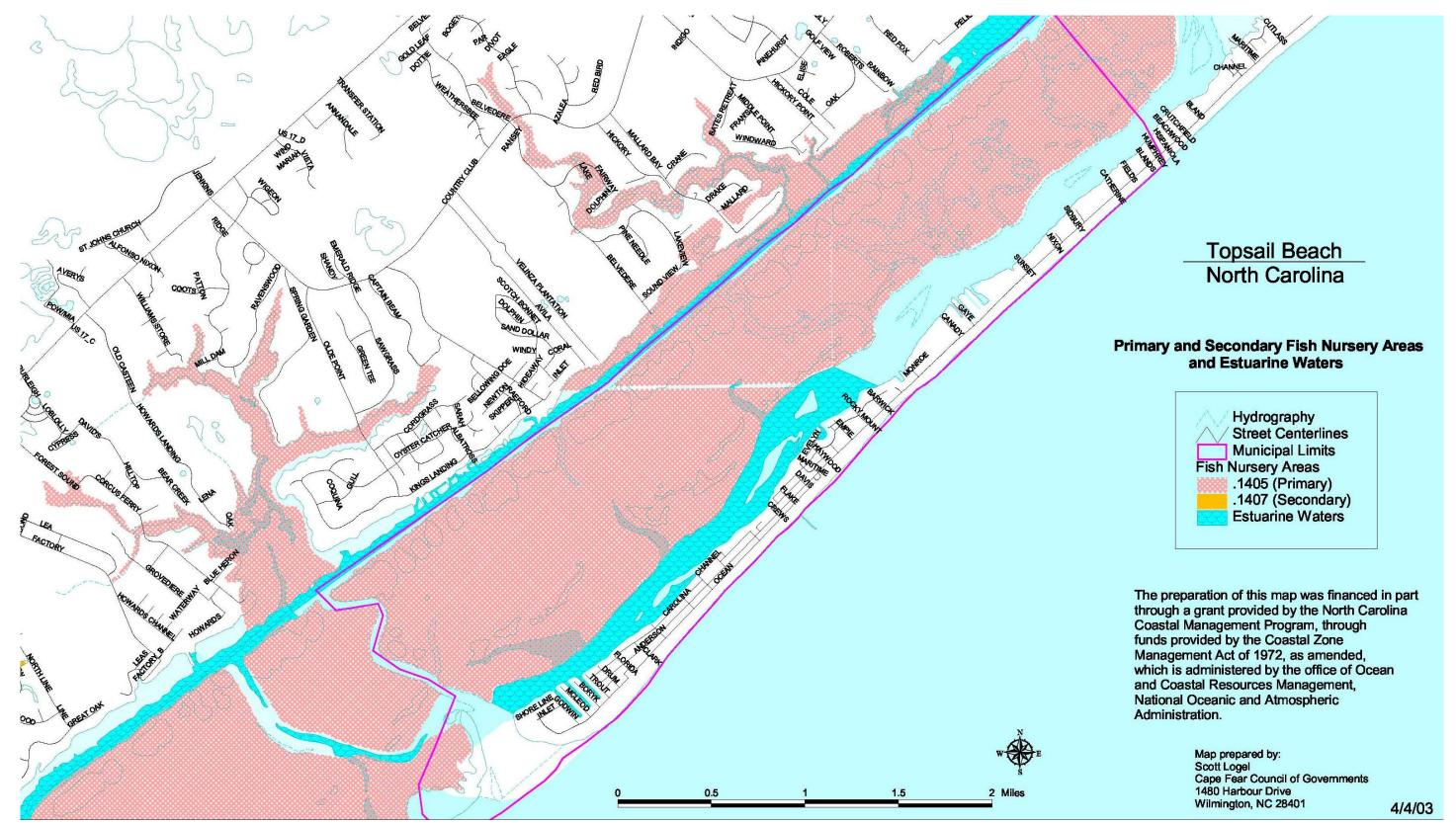


Figure A-3, Primary Nursery Areas

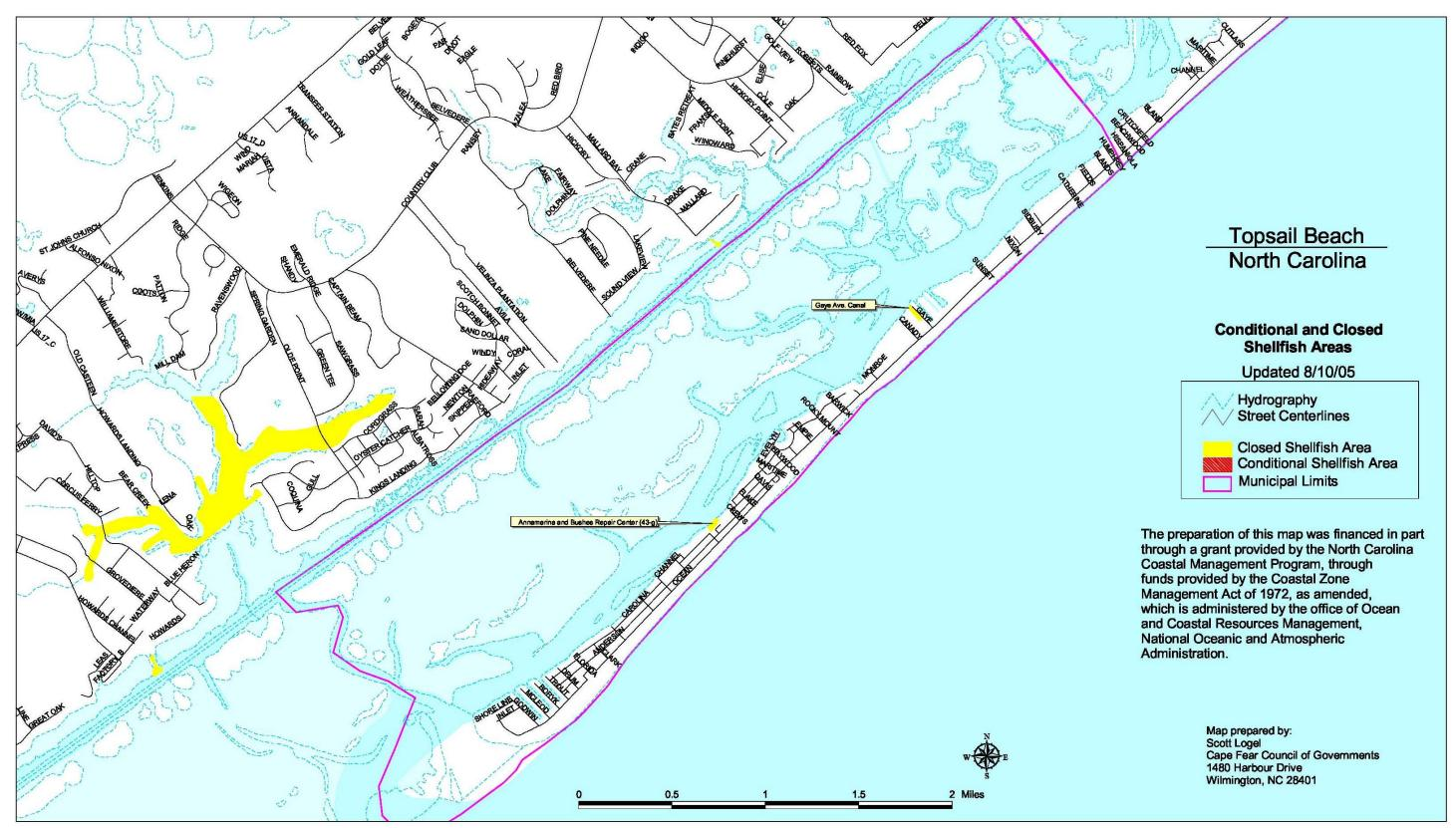


Figure A-4, Shellfishing Closures

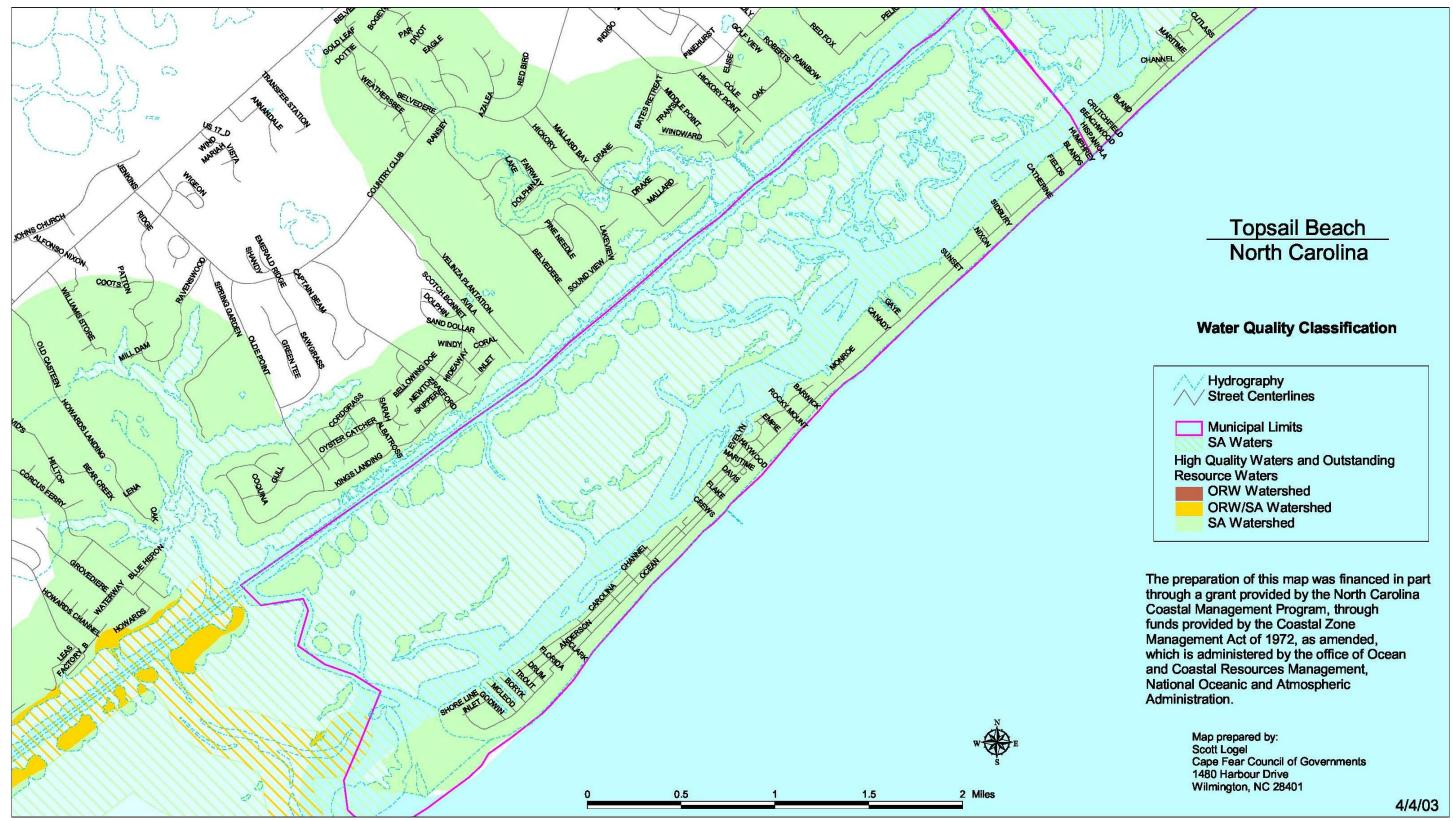
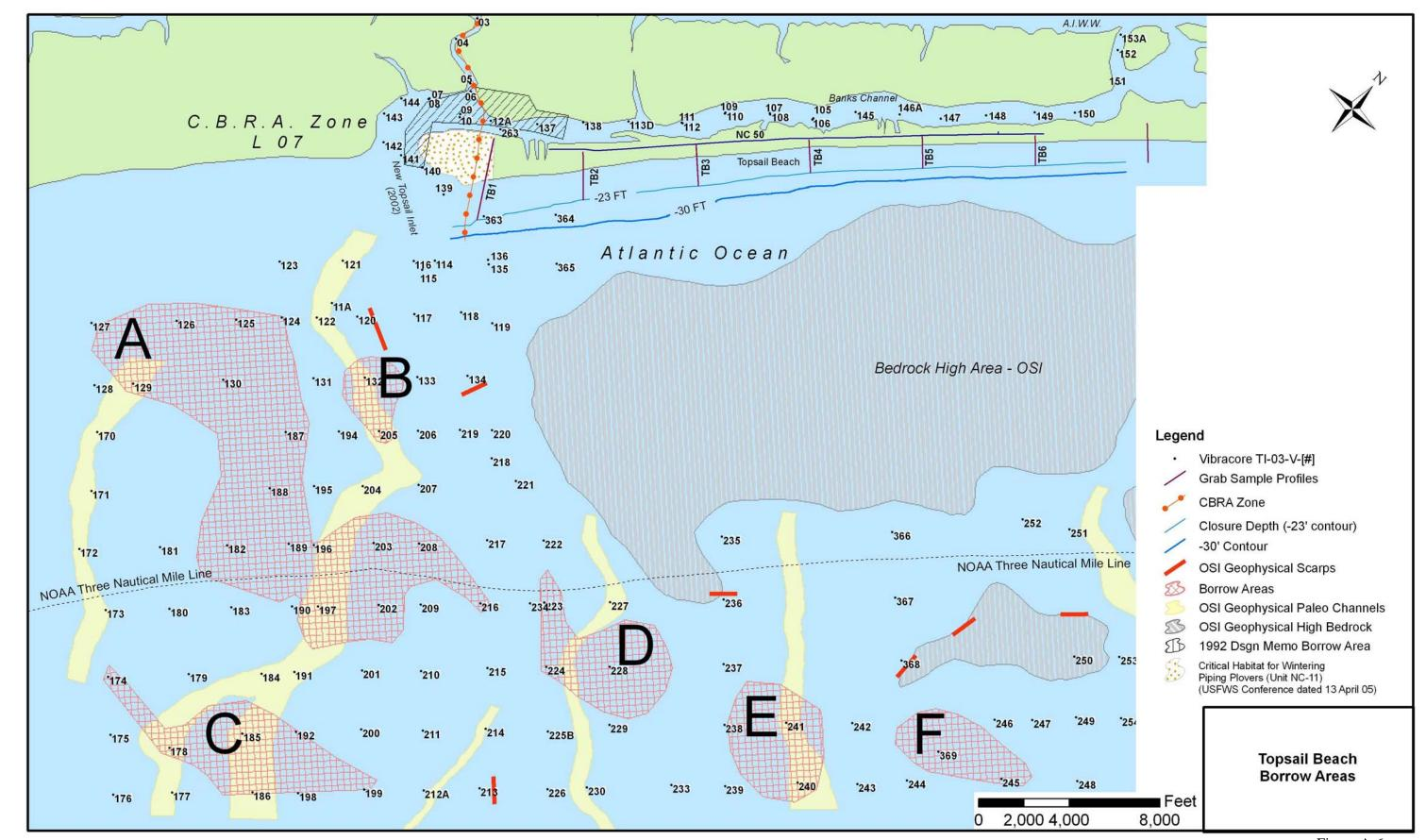


Figure A-5, Water Quality Classification



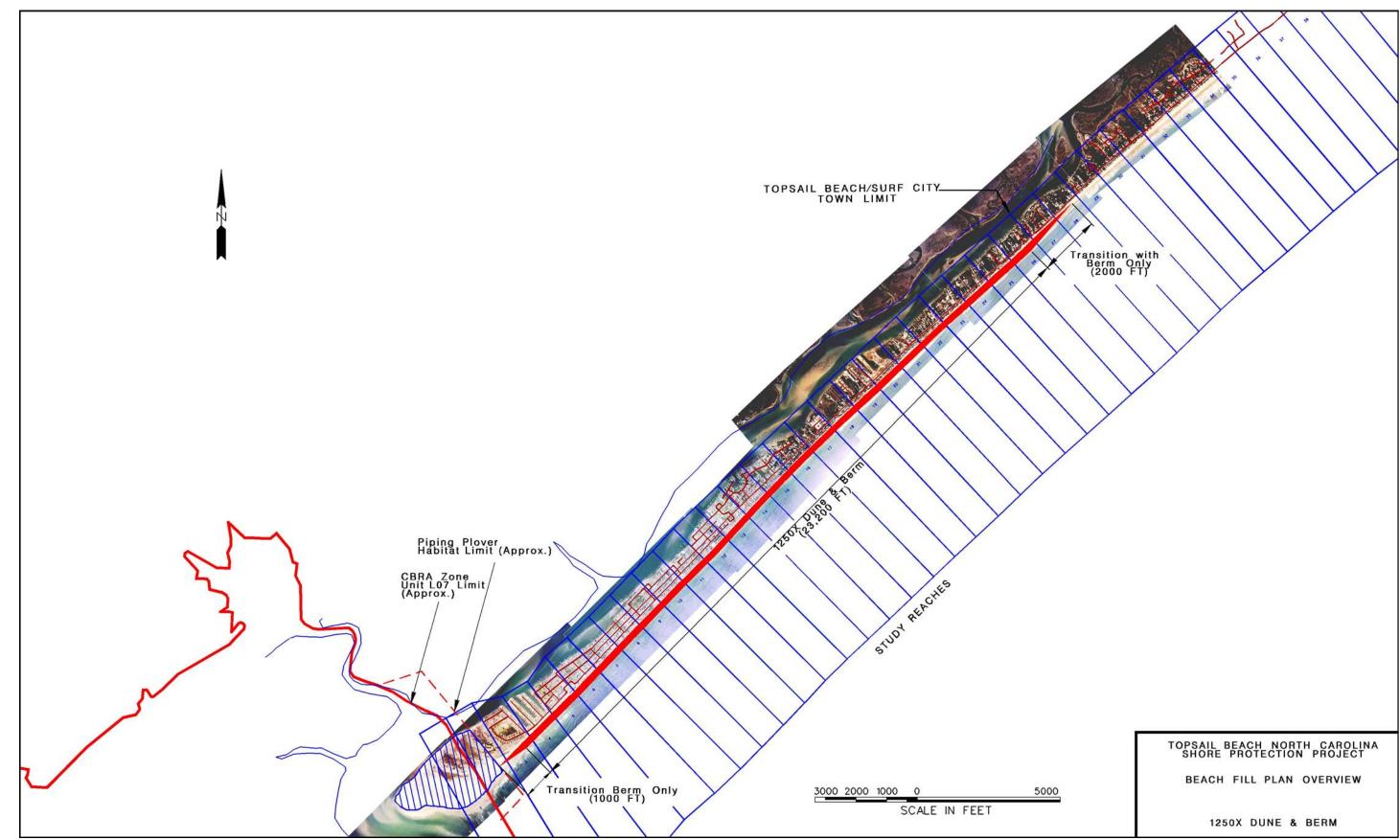


Figure A-7 Selected Plan, Overview

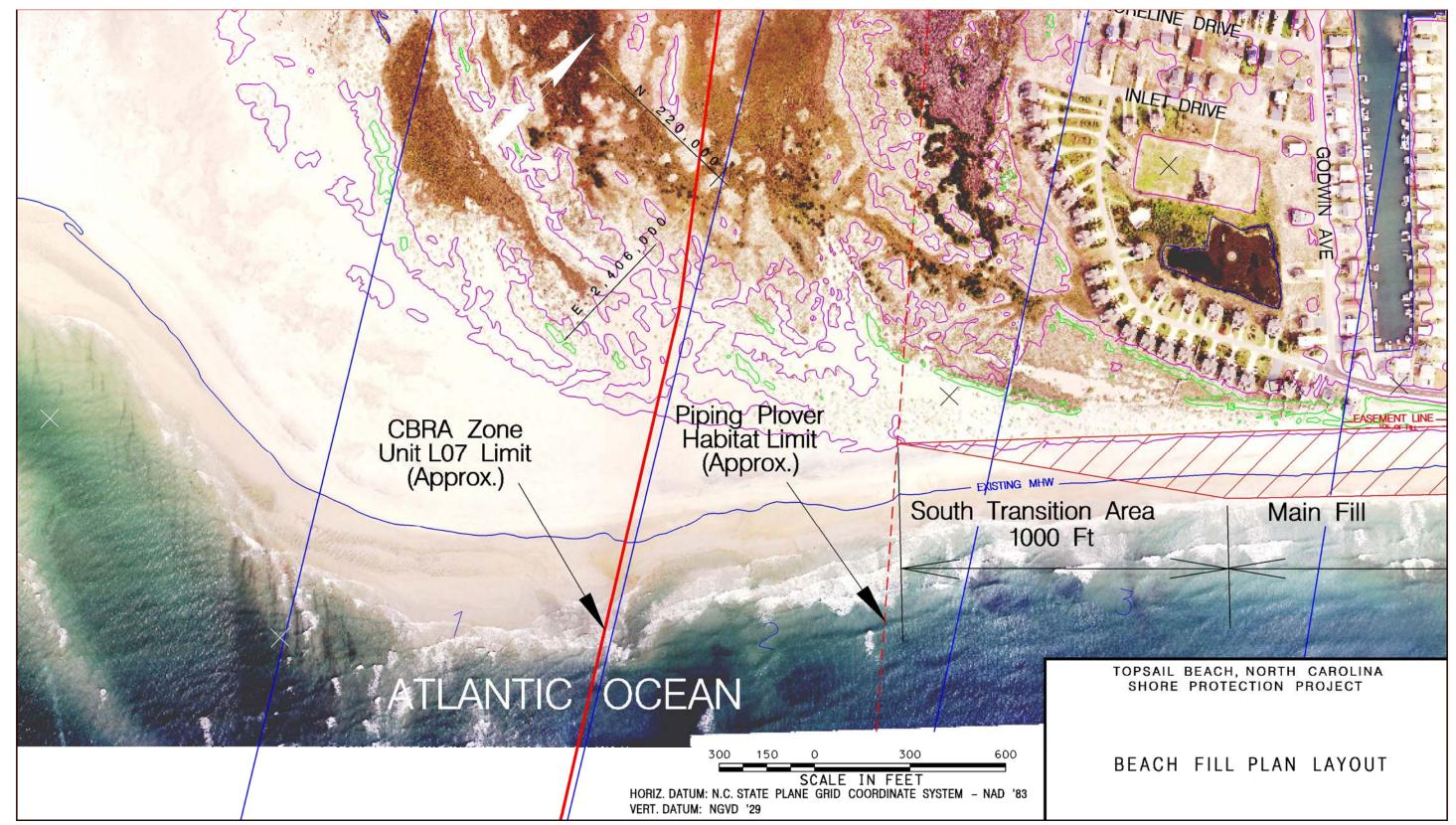


Figure A-8, 1 of 7, Plan Details, Reaches 1-3




Figure A-8, 2 of 7, Plan Details, Reaches 4-7

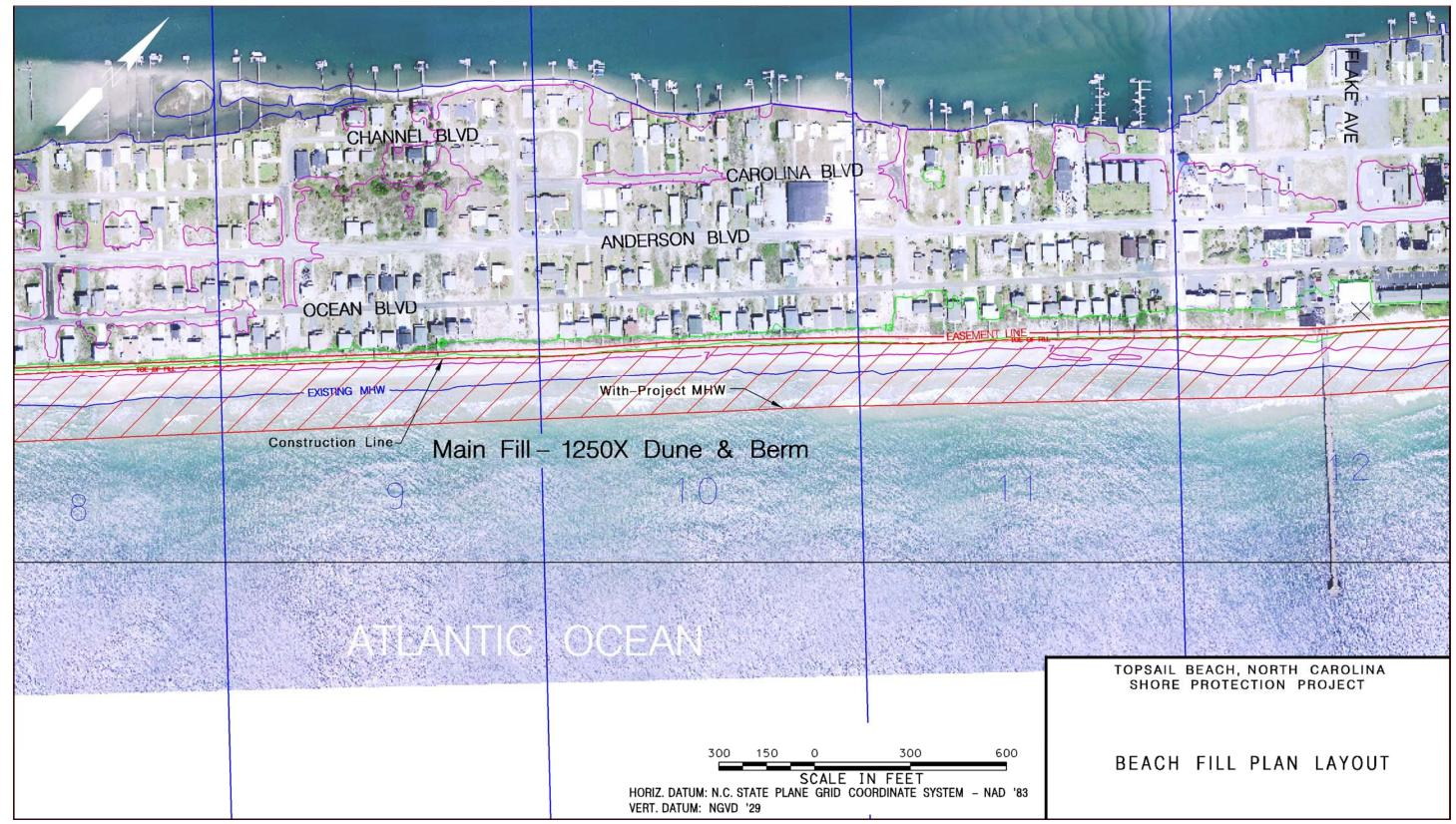


Figure A-8, 3 of 7, Plan Detail, Reaches 8-11

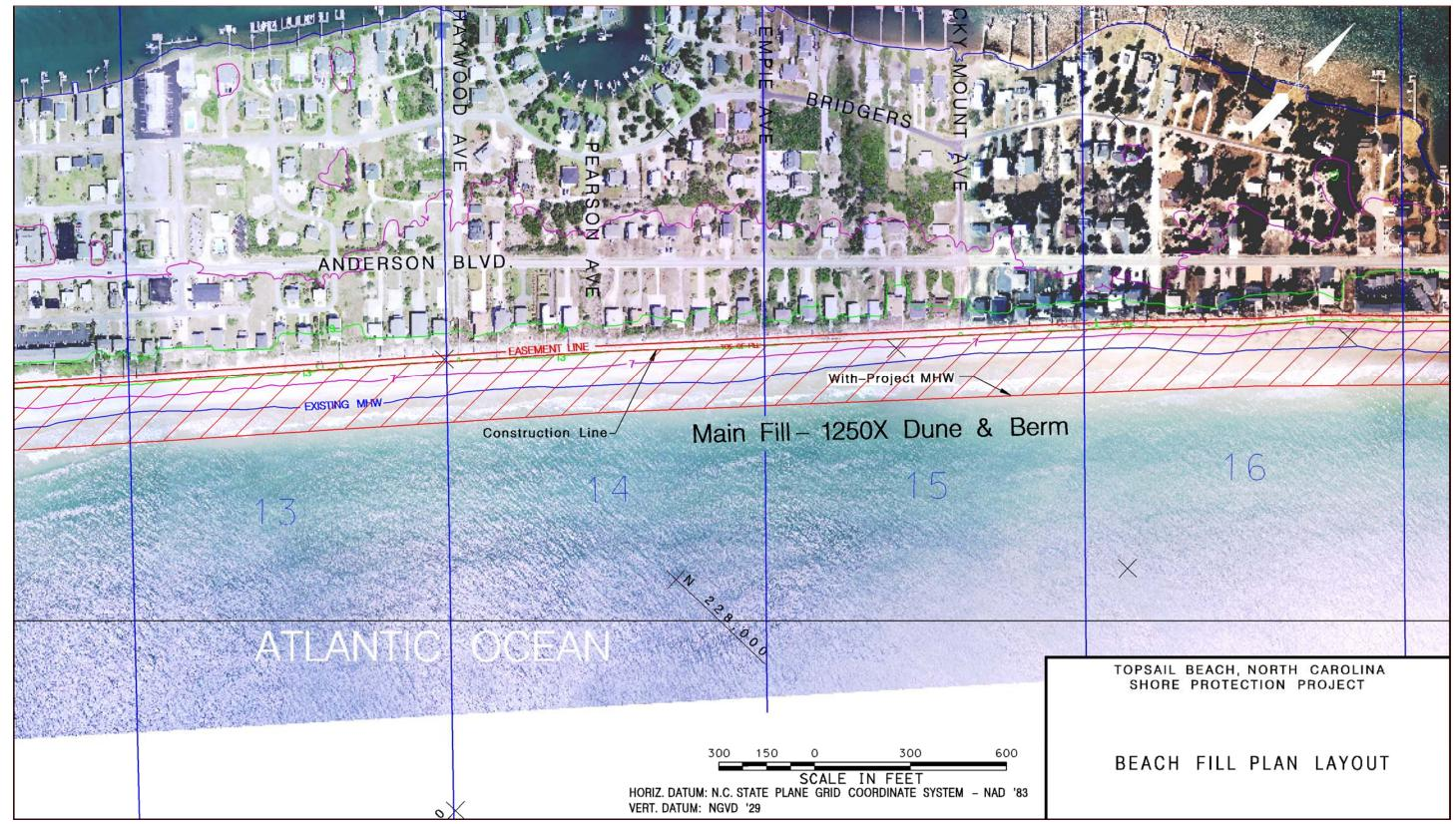


Figure A-8, 4 of 7, Plan Details, Reaches 12-16

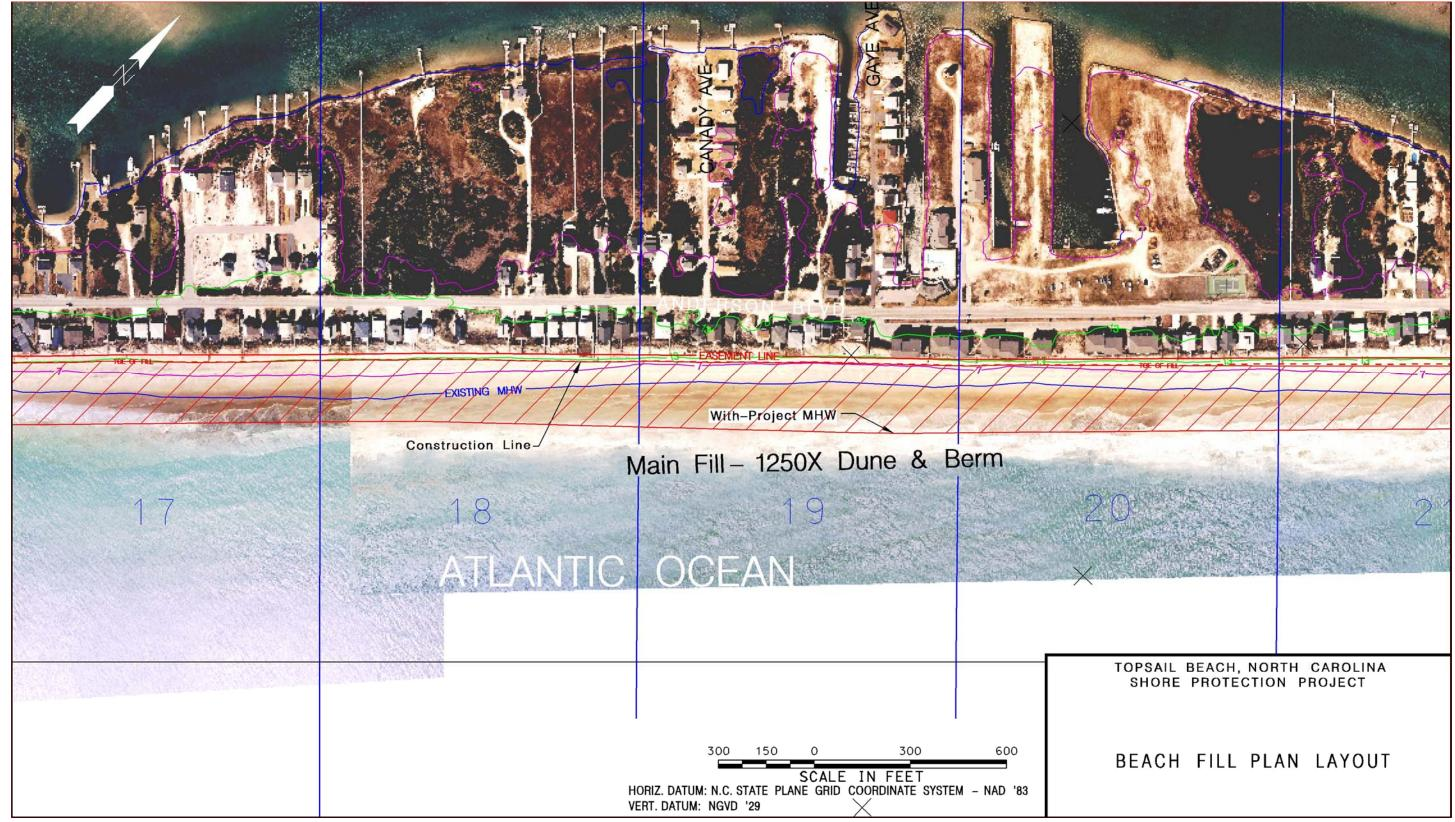


Figure A-8, 5 of 7, Plan Details, Reaches 17-20




Figure A-8, 6 of 7, Plan Details, Reaches 21-24

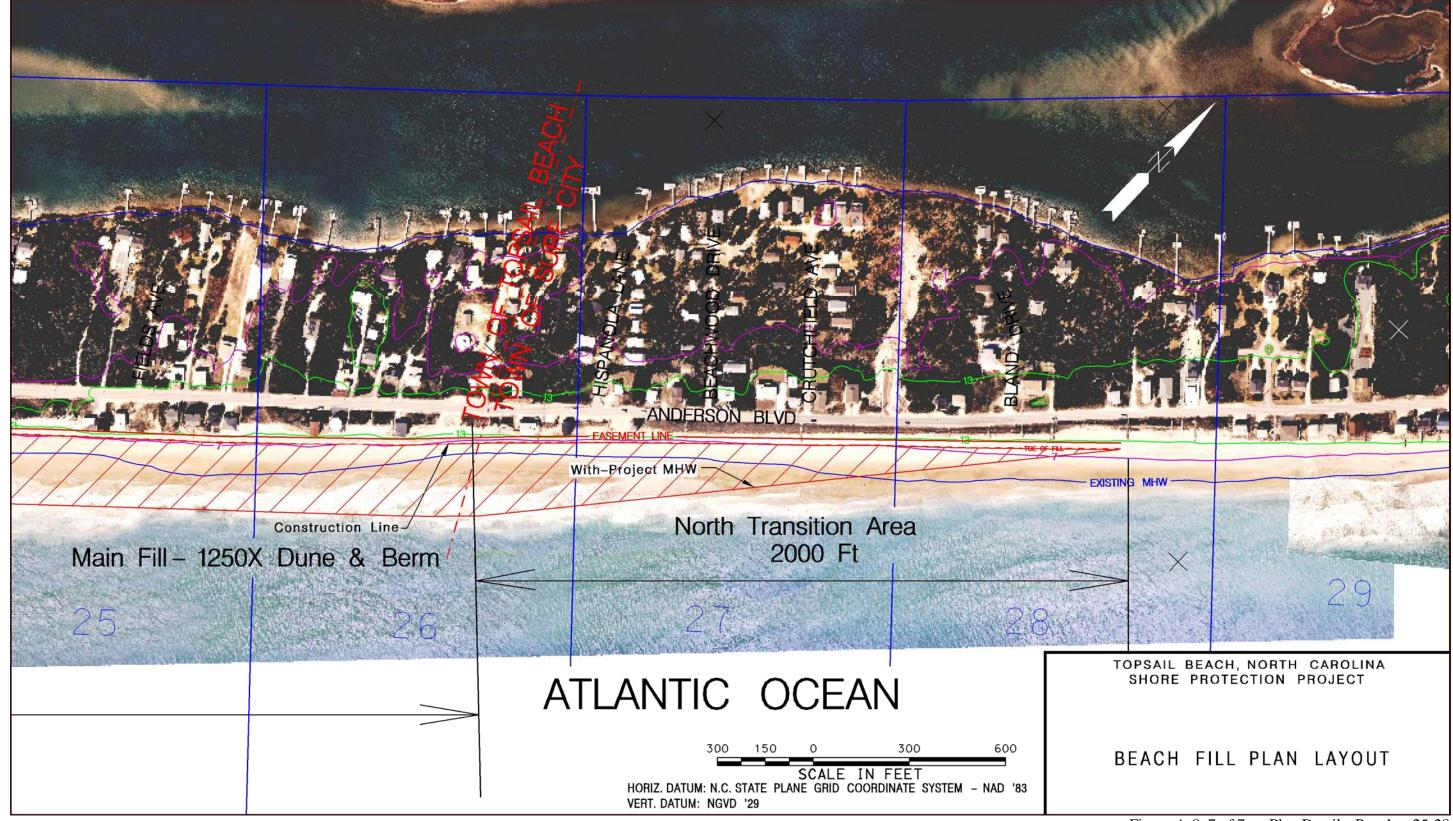


Figure A-8, 7 of 7, Plan Details, Reaches 25-28