
*Mean Sea Level



drain, and a core trench that is filled with selected

The dam is composed of random earth fill, a sand chimney

impervious materials.

Dam	
Top elevation 1107.5' MSL	*
Maximum height 148	3'
Length 1750	
Top width 30	
Maximum base width)'
Spillway	
Crest elevation 1075' MS	L
Width 400)'

SpillwayCrest elevation1075' MSLWidth400
Outlet Works Number of outlet gates
PoolElevation of conservation pool1030' MSLElevation of maximum flood pool1075' MSLElevation of minimum pool1000' MSL

Size

tion of conservation pool	T030, W2
tion of maximum flood pool	1075' MS
tion of minimum pool	1000' MS
voir at conservation pool	1475 acre

amphibians. insects and wildflowers in their nativ	
US ARMY CORPS OF EI	

IGINEERS

Park and one at Marley's Ford watertowl impoundment. ampinoians, miserts and withitowers in their native habitat. Two wildlife viewing platforms are located at Dark Mountain .tetided evi



Zrails

and Warrior Creek. including Dark Mountain, Overmountain Victory Trail (OVT), pedestrian traffic and three are open to mountain biking Cyclists Club, volunteers, and staff. All trails are open for that is maintained by local partners, Brushy Mountain W. Kerr Scott Reservoir provides a multi-purpose trail system

onto the trail. Proper shoes, apparel, and water are essential. Visitors are reminded to take precautions before heading Horses and motorized vehicles are not allowed on trails.

you find them so others can enjoy them. etiquette, and leave plants, rocks, and historical artifacts as setting out. Visitors are reminded to use proper trail Be prepared for the weather and check forecasts before

Facebook page. please contact the Visitor Assistance Center or check our conservation pool. For further information about trail status, amounts of rain and/or when lake levels rise above the Trails may be temporarily closed after receiving significant

Interpretive Services

Center (EEC), at community events, and in public schools. Programs are presented in the Environmental Education rate environmental education and water safety. W. Kerr Scott Reservoir staff provide programs that incorpo-

Monday-Friday.....8:00am-4:30pm

www.saw.usace.army.mil/Locations/District

www.facebook.com/W-Kerr-Scott-Reservoir-

LakesandDams/WKerrScott.aspx

Motorists traveling through the state who need assistance

IN AN EMERGENCY DIAL 9-1-1

499 Reservoir Rd Wilkesboro, NC 28697

US Army Corps of Engineers

W. Kerr Scott Dam and Reservoir

may dial *47 which is *HP on a cellular phone.

W. Kerr Scott Dam and Reservoir

Physical Address

499 Reservoir Rd. Wilkesboro, NC 28697

Hours of Operation

Phone Numbers

Social Media

Website

Facebook

Emergency Information

Wilkes Medical Center

government property.

Ĩ

US Army Corps

of Engineers®

Center at 336.921.3390 for EEC operating hours. open to the public. Please contact the Visitor Assistance leading technology and hands-on exhibits. The EEC is the local community. The EEC provides programs through the summer occasionally featuring special guests from Programs are also presented in the campgrounds throughout

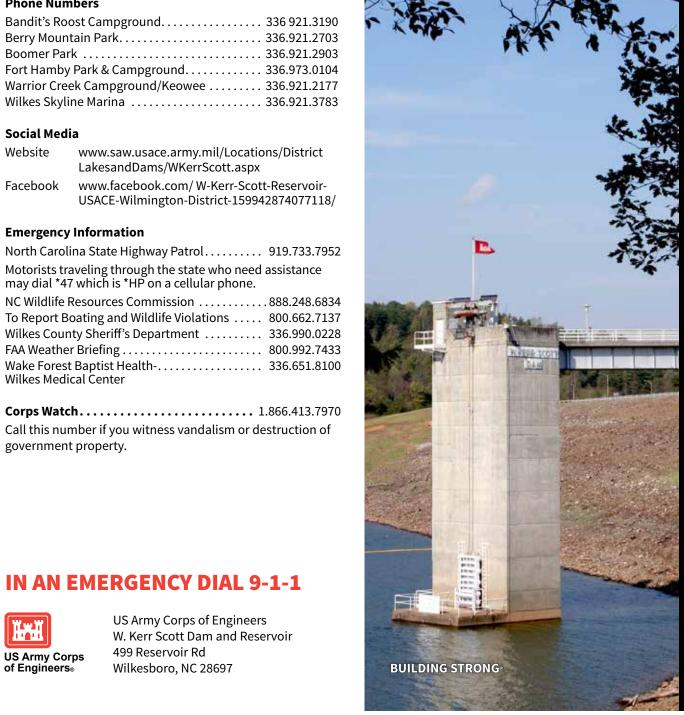


Vature Observation: Watchable Wildlife

of waterfowl can be viewed at wildlife observation. Many types hiking, birding, photography, and areas are open year-round for Inspitat. Wildlife management to observe wildlife in its natural with excellent opportunities Scott Reservoir provide visitors The lands and waters of W. Kerr

trails provide opportunities to view Our multi-purpose and interpretive around the reservoir. various times of the year on and

birds, trees, mammals, reptiles,





guidzia bas guitauH

are ADA accessible. fishing piers. Piers at Smithey's Creek and Keowee Park permitted by vessel and along the shoreline including five and can be found in the Regulation Digest. Fishing is sbneJ əmeD DN bəhzildetsə əre seəre tnəməgenem əfilbliW ment areas, permitted shoreline, and open waters. -agenem afilbliw xis te aldelieve are saitinutroppo gnitnuH

or online at www.ncwildlife.org/. Carolina Wildlife Resources Commission at 800.628.3773 For complete hunting and fishing regulations contact North







on or near the shelters. For Laura Shelter and Forest Edge

Use of the picnic shelters is free of charge on a first-come,

Reservations will be posted in a designated location

select gatehouses.

Recreation

call 877.444.6777 or go online at www.recreation.gov/. first-served basis unless reserved. To make reservations

the Beautiful pass at the Visitor Assistance Center or at

Visitors may reduce their cost by purchasing a US Army

recreation areas either by park attendant or honor vaults.

archery. User fees are collected at the entrance of most hiking, hunting, picnicking, swimming, disc golfing, and

Reservoir include biking, boating, camping, fishing,

W. KERR SCOTT DAM AND RESERVOIR

US ARMY CORPS OF ENGINEERS

Recreational opportunities at W. Kerr Scott Dam and

Corps of Engineers annual day use pass or America



registration, please contact the North Carolina

.equirements.

Boating

For information concerning boating regulations and

in compliance with U.S. Coast Guard boating safety

regulations and restrictions. Vessels must have safety

around the reservoir for the convenience of boaters.

All vessels must be operated in accordance with posted

Seven boat ramps and three canoe launches are located

equipment, including personal flotation devices, on board

calling 877.444.6777 or go online at www.recreation.gov/. recommended. Camping reservations can be made by Camping reservations are available and highly

archery course, and the 900-seat Forest Edge Amphitheater. trails. Fort Hamby Park also includes a disc golf course, basketball court, playground equipment, and multi-purpose include a shower house, dump station, swim beach, each campground. Facilities at each campground electric sites and tent sites. Group sites are available at Warrior Creek. All three campgrounds offer water and Camping is available at Bandit's Roost, Fort Hamby, and guidmed



loaner stations for use during their visit. check out a free life jacket at the gatehouse or life jacket Visitors are encouraged to wear life jackets. Visitors can are for registered campers and their visitors only. Mountain, Boomer, and Fort Hamby parks. The swim Swim beaches open to the public are located at Berry

mooring points, public docks, and other areas designated

The US Army Corps of Engineers

and the

State of North Carolina

Welcome Von to

W. Kerr Scott Dam and Reservoir!

W. Kerr Scott Dam and Reservoir is located in the Yadkin

This man-made lake offers extensive opportunities for

In 1929, the first studies to control the upper Yadkin River

were started. The Wilkesboro Dam and Reservoir Project

was authorized for construction by the Flood Control Act

investigations, studies, and reports were completed to

determine the most desirable type system to harness the

flood waters of the Yadkin River and prevent a recurrence

of the damaging floods such as those that occurred during

During the intervening years between 1929 and 1960 various

River Valley situated near the foothills of the

outdoor recreational activities.

which was approved on July 24, 1946.

1899, 1916, and 1940.

Appalachian Mountains of western North Carolina.

by the District Commander.

beaches at Bandit's Roost and Warrior Creek campgrounds

risk is permitted, except at boat launch ramps, certain Swimming, wading, snorkeling, or scuba diving at one's own **B**nimmiw²

> Congress authorized the Wilkesboro Dam and Reservoir in 1960 and construction began in September of that year. In August of 1962, the Dam and Reservoir construction phase was completed for the purposes of flood control and

In 1963, the official name was changed by Congress to "W. Kerr Scott Dam and Reservoir" in honor of former Governor and US Senator from North Carolina, William Kerr Scott. Senator Scott was instrumental in obtaining approval for the construction of the dam and reservoir. He was also well known for his work as a farmer and dairy-

man and his interest in the development of water resources.



Water Supply

History

water supply.

The project's four primary purposes are flood control, water supply, recreation, and fish and wildlife conservation. In order to serve its authorized purposes, the reservoir level is maintained during normal times at the top of conservation pool (elevation 1030 feet above mean sea level). While this operation can be followed during most years and does provide nearly ideal conditions, there are times when inflows into the reservoir must rise into the flood control pool if damaging flows downstream are to be prevented.

In periods of drought, the level must be drawn down to provide necessary flows downstream. As a result of fluctuating lake levels, some recreation areas will be temporarily closed.

Volunteer Program America's public lands and natural resources are a national treasure. Developing trails and other ways for the general public to interact with the outdoors provides the framework for a new generation of those interested in America's resources.

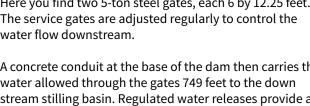
The US Army Corps of Engineers invites you to become a volunteer. If you would like to volunteer your time and skills by performing services such as maintaining trails, improving natural resources habitat, conducting environmental educational programs, or lake clean-up, please contact the Visitor Assistance Center. If you are interested in volunteering at a different US Army Corps of Engineers project, please visit www.volunteer.gov/.



Flood Control

The US Army Corps of Engineers manages the Yadkin River by capturing excess floodwaters and regulating daily flows. Water moves from the upstream reservoir through an approach channel and into an intake tower. Here you find two 5-ton steel gates, each 6 by 12.25 feet. The service gates are adjusted regularly to control the

water flow downstream. A concrete conduit at the base of the dam then carries the water allowed through the gates 749 feet to the down stream stilling basin. Regulated water releases provide a normal conservation pool for flood control, water supply,



recreation, and fish and wildlife conservation.

W. KERR SCOTT DAM AND RESERVOIR

Welcome

