

US Army Corps Of Engineers Wilmington District

PUBLIC NOTICE

Issue Date: January 30, 2013 Comment Deadline: February 28, 2013 Corps Action ID #: SAW-2009-01730 TIP Project No. C-4901 A, D

The Wilmington District, Corps of Engineers (Corps) has received an application from Mr. Marc Hamel of the North Carolina Department of Transportation Rail Division (NCDOT Rails), seeking a Department of the Army permit authorization for permanent impacts to 1154 linear feet of jurisdictional stream channels and 3.48 acres of jurisdictional wetlands adjacent to Jimmy's Creek which is a tributary of the Yadkin River, associated with the proposed safety improvements to approximately 4.2 miles of existing rail corridor located south of Bower Station to Lake Station, south of Thomasville, in Davidson County, North Carolina. The NCDOT Rails has identified this project as TIP Project C-4901A, D.

Specific plans, alternatives, and locations are described below and shown on the attached plans. This Public Notice and all attached plans are also available on the Wilmington District Web Site at

http://www.saw.usace.army.mil/Missions/RegulatoryPermitProgam.aspx

Applicant:

N C Department of Transportation; Rail Division Attn: Mr. Marc Hamel 1553 Mail Service Center Raleigh, NC 27699-1553

Authority

The Corps will evaluate this application and decide whether to issue, conditionally issue, or deny the proposed work pursuant to applicable procedures of Section 404(b) of the Clean Water Act (33U.S.C. 1344).

Location

The project area associated with the C-4901 project encompasses approximately 183.3 acres and generally consists of the area within 100 feet of the center of the existing railway and outward along Upper Lake Road (State Route [SR] 2024) and Turner Road (SR 2005). Along these roadways, the project area extends up to 1475 feet from the existing rail line with widths that range from 75 to 350 feet from the roadway center. This existing rail corridor is located south of Thomasville, in Davidson County, North Carolina. Water resources within the project area include Jimmy's Creek which part of

the Yadkin River Basin (U.S. Geological Survey [USGS] Hydrologic Unit [HUC] 03040103). The approximate midpoint of the project is located at 35.8453° N., -80.1806° W.

Existing Site Conditions

The rail within the project corridor currently consists of a single track, allowing one train access to this portion of the rail at any given time. NCDOT Rails proposes to construct a second track adjacent to the existing track. The rail corridor north of Bowers and south of Lake currently has double tracks and this project will eliminate traffic bottlenecks. This section of rail previously contained two tracks; however, portions of the double track were removed as redundant in the 1960's as part of a signal system improvement project. Since that time, rail traffic has greatly increased and additional capacity and service reliability are needed. In addition, the alignments of specific curves in this section inhibit the ability to achieve high speed passenger train service.

The rail corridor is located southwest of Thomasville to just northeast of Lexington running adjacent to Jimmy's Creek in rolling topography consisting of open ridges and wooded valleys typical of the North Carolina Piedmont. Land use in the area around the rail corridor is mostly industrial with an active granite quarry, an asphalt plant, and a county landfill with a few rural residential properties including a trailer park located at the Lower Lake Road crossing.

Axiom Environmental, Inc., consultants for NCDOT Rails, conducted a jurisdictional delineation of the proposed project property. Mr. John Thomas of the Raleigh Regulatory Field Office, Wilmington District Corps of Engineers conducted site inspections with ECS Carolinas consultants to verify these jurisdictional delineations on May 4, 2010.

Applicant's Stated Purpose

This project will improve overall corridor capacity and improve passenger train schedule reliability by allowing freight and passenger trains to quickly and efficiently maneuver past one other. In addition, the implementation of this project is intended to provide a combination of alignment and safety improvements to provide high speed passenger service on one of the most heavily traveled railroads in the state.

Project Description

The rail within the project corridor currently consists of a single track, allowing one train access to this portion of the rail at any given time. The Rail Division proposes to construct a second track adjacent to the existing track. The rail corridor north of Bowers and south of Lake currently has double tracks and this project will eliminate traffic bottlenecks. This section of rail previously contained two tracks; however, portions of the double track were removed as redundant in the 1960's as part of a signal system improvement project. Since that time, rail traffic has greatly increased

and additional capacity and service reliability are needed. This project is divided into two sections:

- Rail grading (C-4901A), which will include preparation for the second track, replacement of the rail bridge superstructure over Abbott's Creek, replacement of the rail bridge over Jimmy's Creek, and rehabilitation of the rail bridge over Rich Fork Creek;
- Track work (C-4901D), which includes the installation of 4.1 miles of the second track.

In addition, the alignments of specific curves in this project rail corridor inhibit the ability to achieve high speed passenger train service. The proposed project will realign the three curves within the project rail corridor that are currently greater than 1° 30' to improve them to the 90 miles per hour design speed for higher speed passenger service. This will include the 1° 54' curve beginning just south of Jimmys Creek (depicted on the attached Design Plans as "Hamby Creek Trib") and the 2° curve that it transitions into (depicted on the attached Design Plans, Sheets 10-12). This compound curve ends just north of Lower Lake Road. The proposed project will also improve the 2° curve beginning south of Abbotts Creek (Design Plans, Sheet 18). The curve realignments will also benefit freights by reducing drag and hence reducing fuel consumption, emissions, and wheel noise. Therefore, NCDOT's track improvements within the corridor focus on increasing safety, track capacity, reliability, and train speed.

Based upon 65 percent plans dated November 15, 2012, and Permit Drawings dated December 6, 2012, the project is anticipated to permanently impact approximately 1154 linear feet of streams and approximately 3.48 acres of jurisdictional wetland areas. In addition to jurisdictional wetlands, one isolated wetland area is anticipated to receive 0.53 acre of impact. All impacts to jurisdictional streams and jurisdictional and isolated wetland areas are anticipated in conjunction with the C-4901A portion of the project. The attached Permit Drawings depict the locations and extents of jurisdictional and isolated area impacts, and the attached Wetland Permit Impact Summary provides details of impacts at each impact site.

Compensatory mitigation for this project is anticipated from warm water stream and riparian wetland mitigation credits from the NCEEP. Based upon agreements stipulated in the "Memorandum of Agreement Among the North Carolina Department of Environment and Natural Resources, the North Carolina Department of Transportation, and the United States Army Corps of Engineers, Wilmington District" (MOA), it is understood that the NCEEP will assume responsibility for satisfying the remainder of Clean Water Act compensatory mitigation requirements for this project (1,474 warmwater stream mitigation credits and 6.77 riparian wetland mitigation credits). The offsetting mitigation provided by the NCEEP will derive from an inventory of assets already in existence within U.S. Geological Survey (USGS) Hydrologic Unit (HU) 03040103. A Mitigation Acceptance Letter from the NCEEP, dated January 4, 2013, was included in the permit request package.

Detailed Study Alternatives

The ranges of alternatives that have been considered include the No-Build Alternative, Alternate Mode of Transportation Alternative, and the Build Alternative within the existing rail corridor that consist of the Best-Fit improvements to the existing facility. After a preliminary evaluation, it was determine that the Best-Fit alternative should be carried forward for detailed study due to its ability to meet the stated Purpose and Need.

Other Required Authorizations

This notice and all applicable application materials are being forwarded to the appropriate State agencies for review. The Corps will generally not make a final permit decision until the North Carolina Division of Water Quality (NCDWQ) issues, denies, or waives State certification required by Section 401 of the Clean Water Act (PL 92-500). The receipt of the application and this public notice combined with appropriate application fee at the North Carolina Division of Water Quality central office in Raleigh will constitute initial receipt of an application for a 401 Water Quality Certification. A waiver will be deemed to occur if the NCDWQ fails to act on this request for certification within sixty days of the date of the receipt of this notice in the NCDWQ Central Office. Additional information regarding the Clean Water Act certification may be reviewed at the NCDWQ Central Office, 401 Oversight and Express Permits Unit, 2321 Crabtree Boulevard, Raleigh, North Carolina 27604-2260. All persons desiring to make comments regarding the application for certification under Section 401 of the Clean Water Act should do so in writing delivered to the North Carolina Division of Water Quality (NCDWQ), 1650 Mail Service Center, Raleigh, North Carolina 27699-1650 Attention: Ms. Karen Higgins by February 19, 2013.

Essential Fish Habitat

This notice initiates the Essential Fish Habitat (EFH) consultation requirements of the Magnuson-Stevens Fishery Conservation and Management Act. The Corps' initial determination is that the proposed project will not adversely impact EFH or associated fisheries managed by the South Atlantic or Mid Atlantic Fishery Management Councils or the National Marine Fisheries Service.

Cultural Resources

The Corps has consulted the latest published version of the National Register of Historic Places and is not aware that any registered properties, or properties listed as being eligible for inclusion therein are located within the project area or will be affected by the proposed work. Presently, unknown archeological, scientific, prehistoric, or historical data may be located within the project area and/or could be affected by the proposed work.

Endangered Species

The Corps has reviewed the project area, examined all information provided by the applicant and consulted the latest North Carolina Natural Heritage Database. Based on available information, the Corps is not aware of the presence of species listed as threatened or endangered or their critical habitat formally designated pursuant to the Endangered Species Act of 1973 within the project area. A final determination on the effects of the proposed project will be made upon additional review of the project and completion of any necessary biological assessment and/or consultation with the U.S. Fish and Wildlife Service and/or National Marine Fisheries Service.

Evaluation

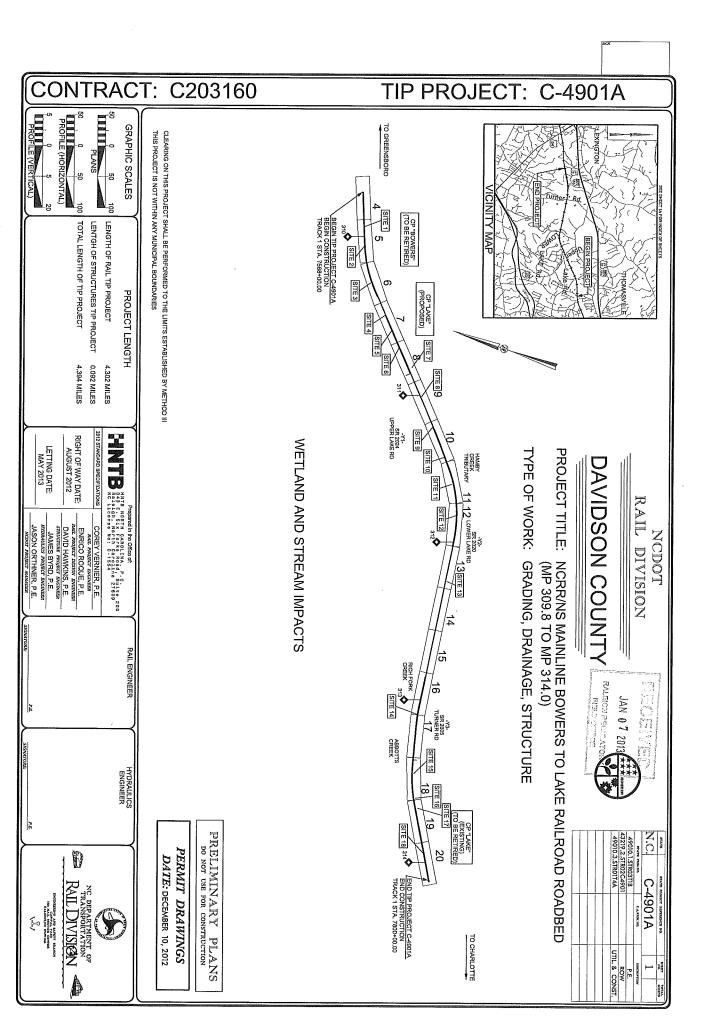
The decision whether to issue a permit will be based on an evaluation of the probable impacts, including cumulative impacts, of the proposed activity on the public interest. That decision will reflect the national concern for both protection and utilization of important resources. The benefit which reasonably may be expected to accrue from the proposal must be balanced against its reasonably foreseeable detriments. All factors which may be relevant to the proposal will be considered including the cumulative effects thereof; among those are conservation, economics, aesthetics, general environmental concerns, wetlands, historic properties, fish and wildlife values, flood hazards, flood plain values (in accordance with Executive Order 11988), land use, navigation, shoreline erosion and accretion, recreation, water supply and conservation, water quality, energy needs, safety, food and fiber production, mineral needs, considerations of property ownership, and, in general, the needs and welfare of the people. For activities involving the discharge of dredged or fill materials in waters of the United States, the evaluation of the impact of the activity on the public interest will include application of the Environmental Protection Agency's 404(b)(1) guidelines.

Commenting Information

The Corps of Engineers is soliciting comments from the public; Federal, State and local agencies and officials, including any consolidate State Viewpoint or written position of the Governor; Indian Tribes and other interested parties in order to consider and evaluate the impacts of this proposed activity. Any comments received will be considered by the Corps of Engineers to determine whether to issue, modify, condition or deny a permit for this proposal. To make this decision, comments are used to assess impacts on endangered species, historic properties, water quality, general environmental effects and the other public interest factors listed above. Comments are used in the preparation of an Environmental Assessment (EA) and/or an Environmental Impact Statement (EIS) pursuant to the National Environmental Policy Act (NEPA). Comments are also used to determine the need for a public hearing and to determine the overall public interest of the proposed activity.

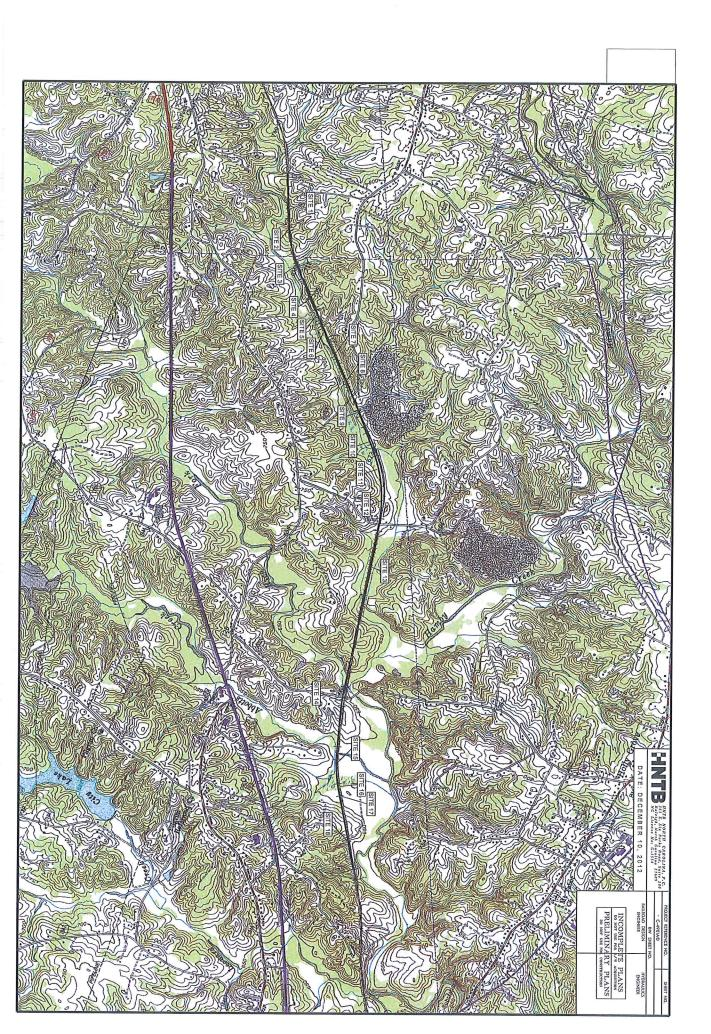
Any person may request, in writing, within the comment period specified in this notice, that a public hearing be held to consider the application. Requests for public hearings shall state, with particularity, the reasons for holding a public hearing. Requests for a public hearing shall be granted, unless the District Engineer determines that the issues raised are insubstantial or there is otherwise no valid interest to be served by a hearing.

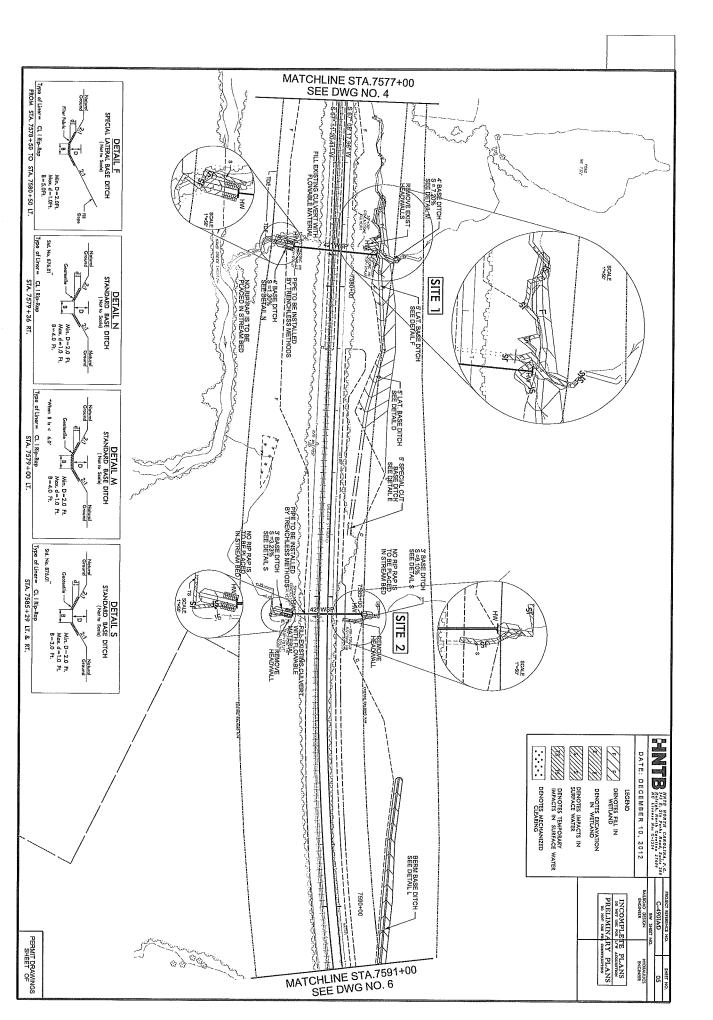
Written comments pertinent to the proposed work, as outlined above, will be received by the Corps of Engineers, Wilmington District, until 5pm, February 28, 2013. Comments should be submitted to John Thomas, Raleigh Regulatory Field Office, 3331 Heritage Trade Drive, Suite 105, Wake Forest, North Carolina 27587.

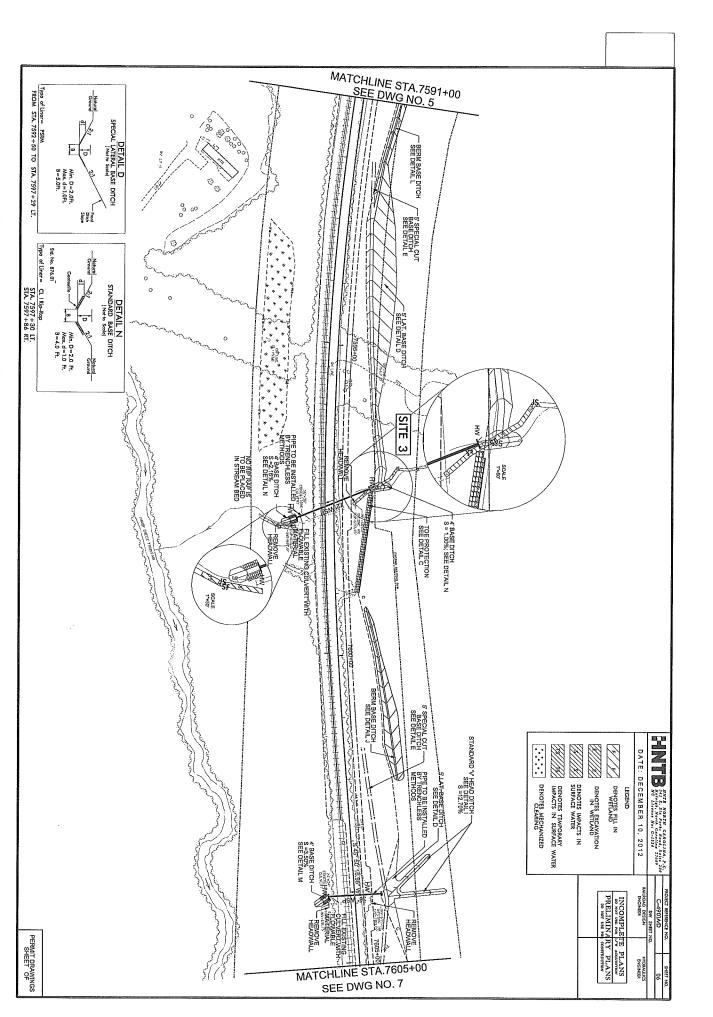


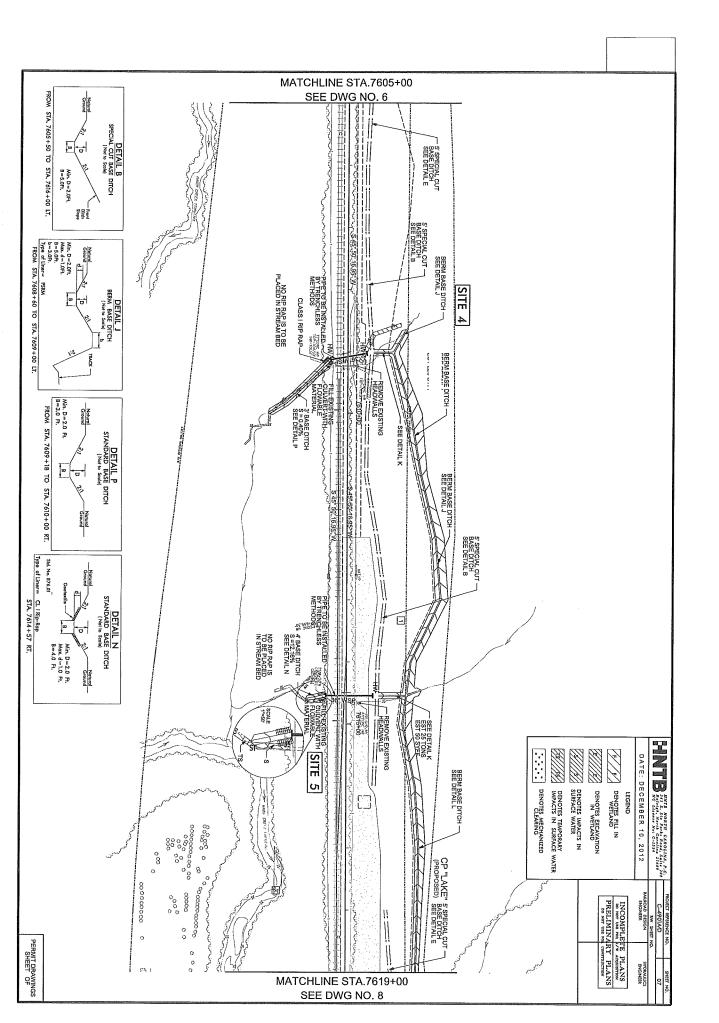
ļ

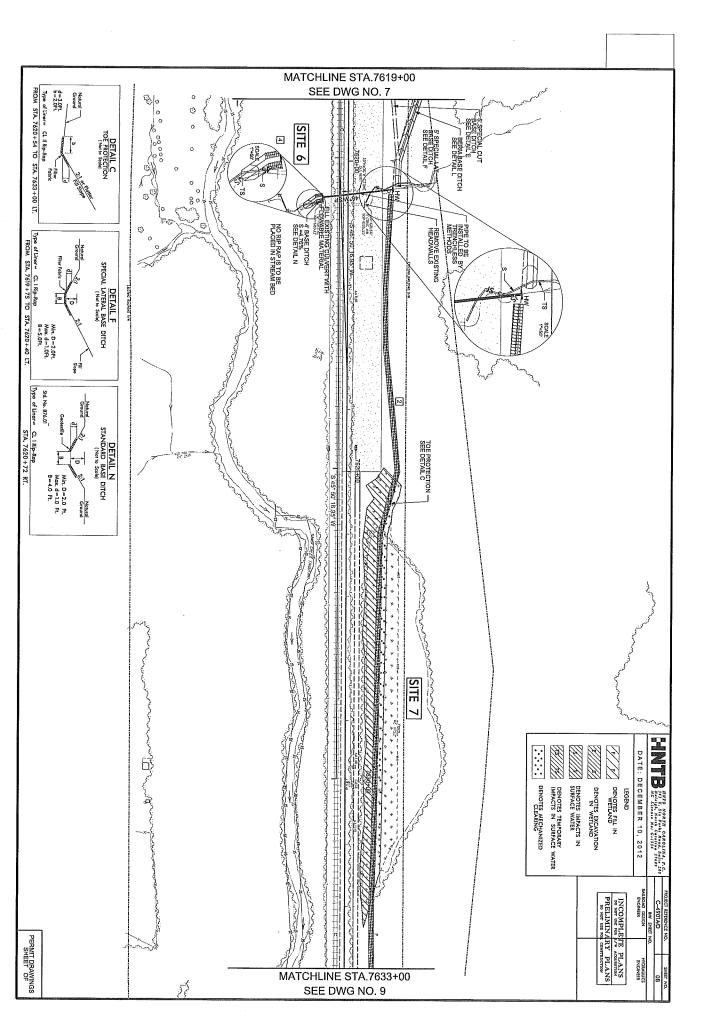
ļ

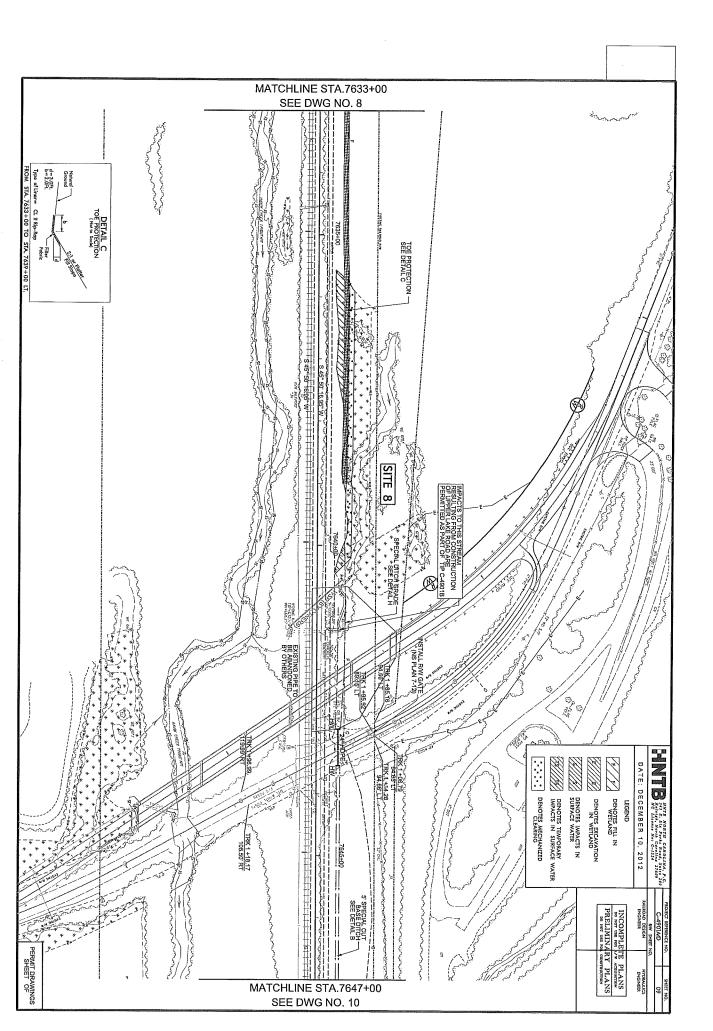


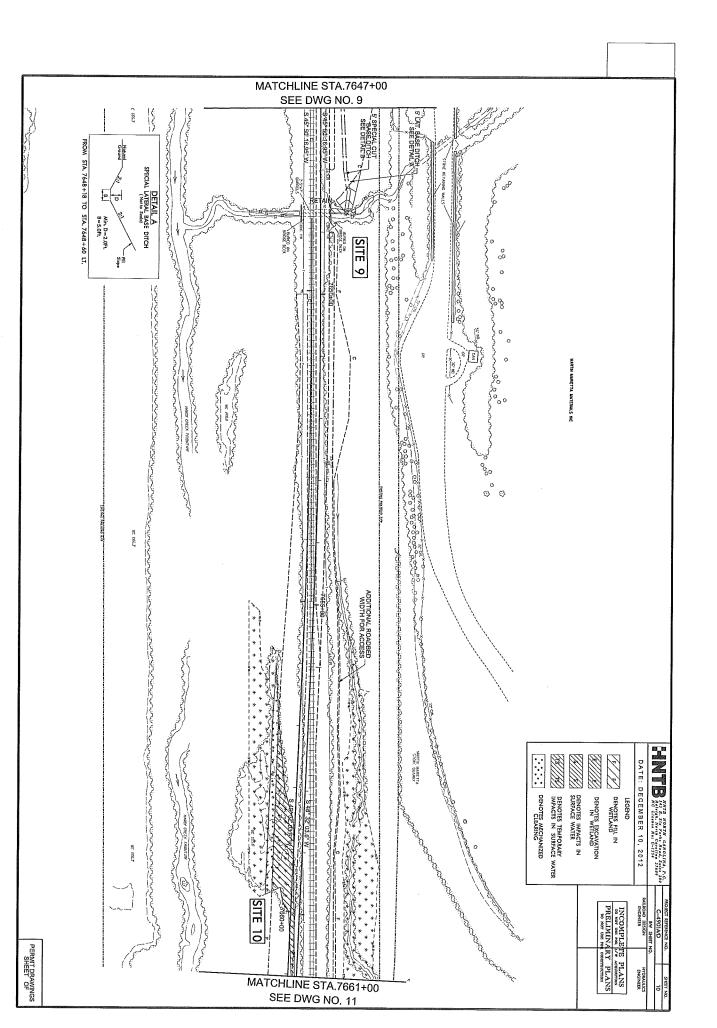


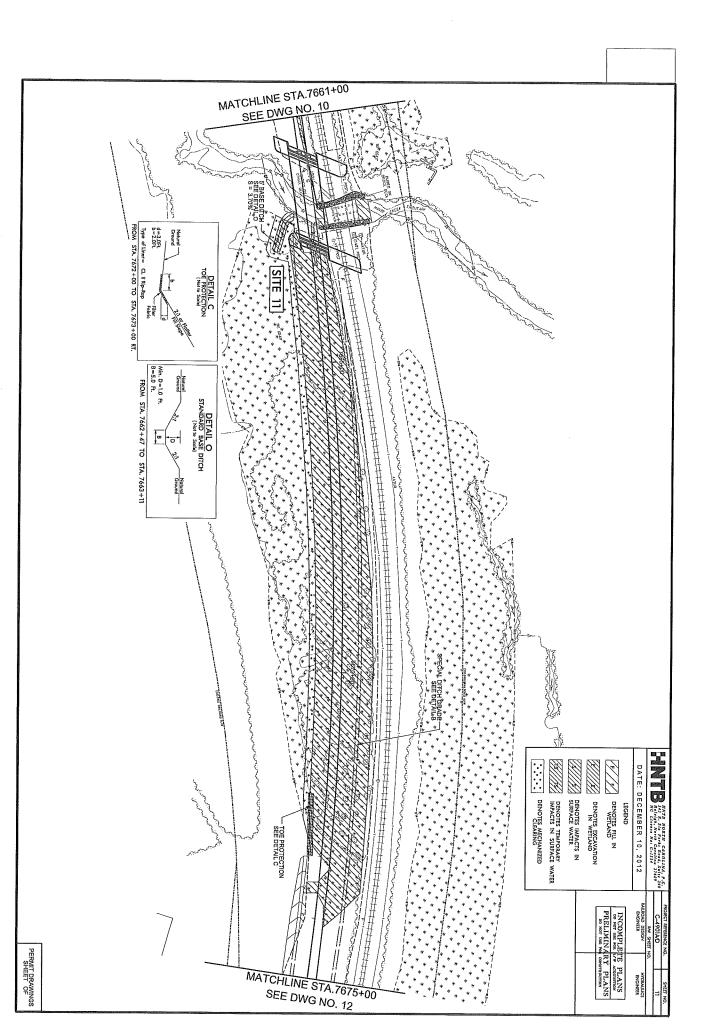


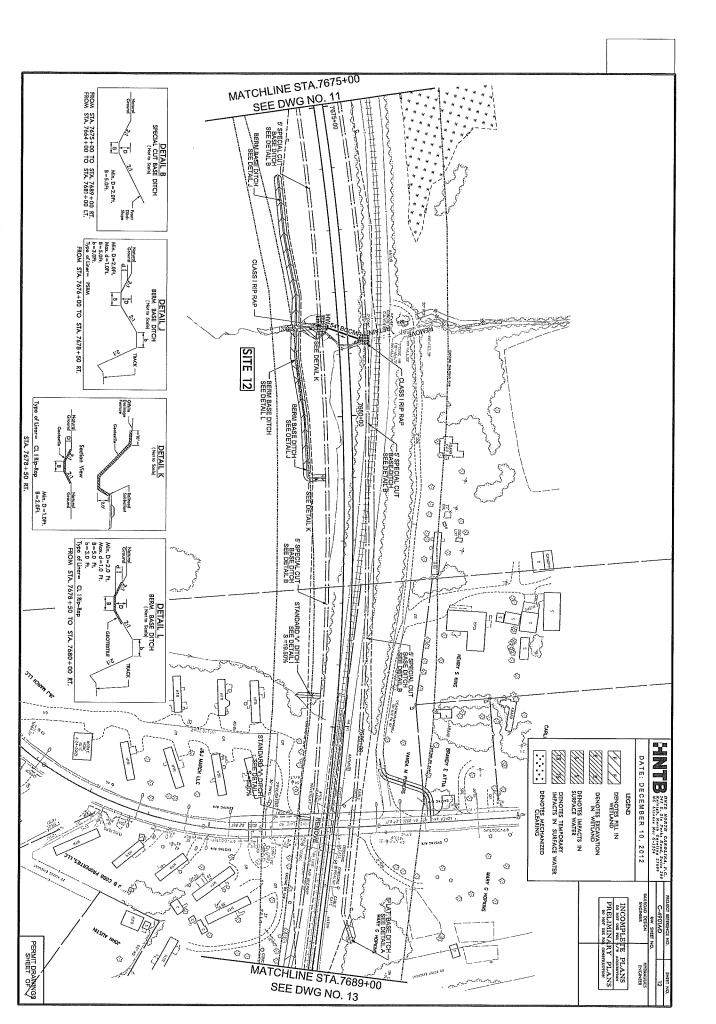


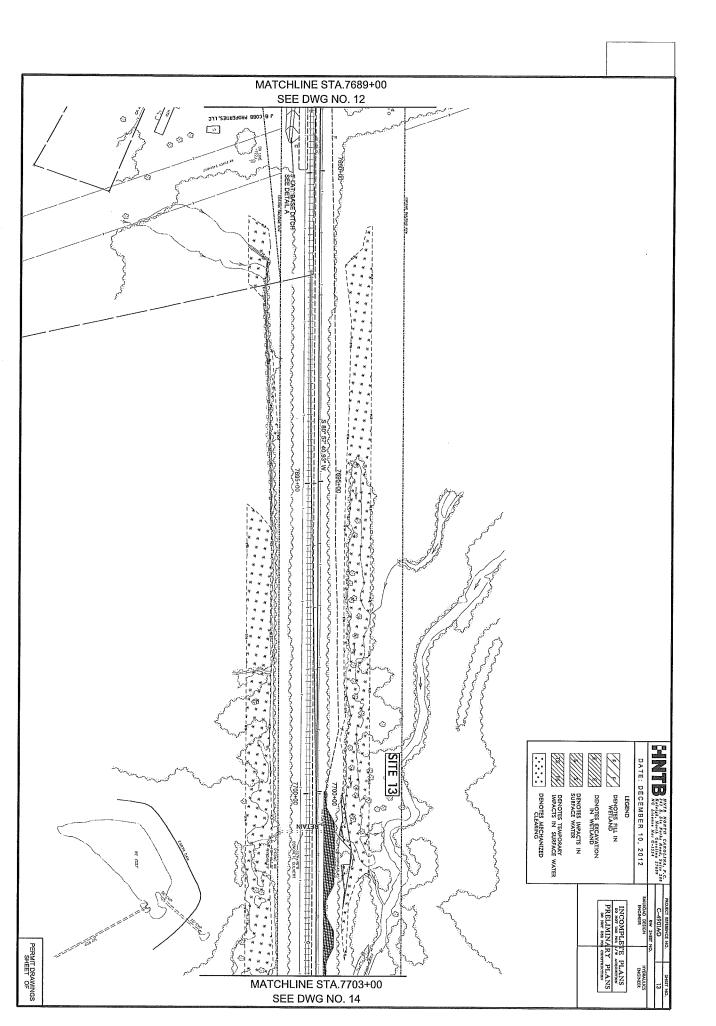


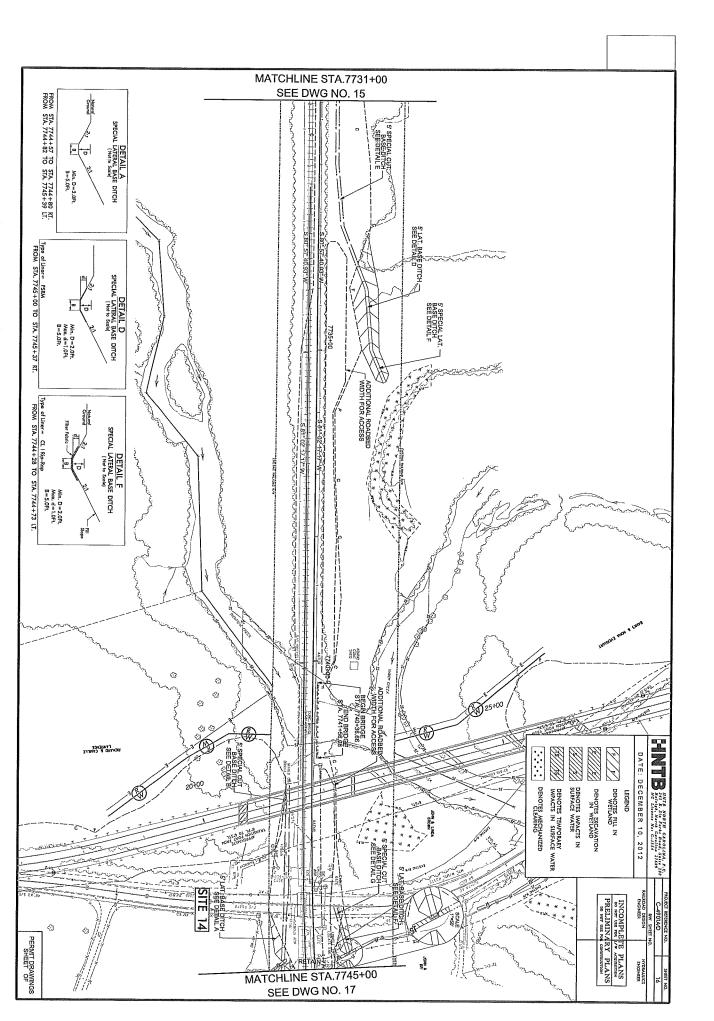


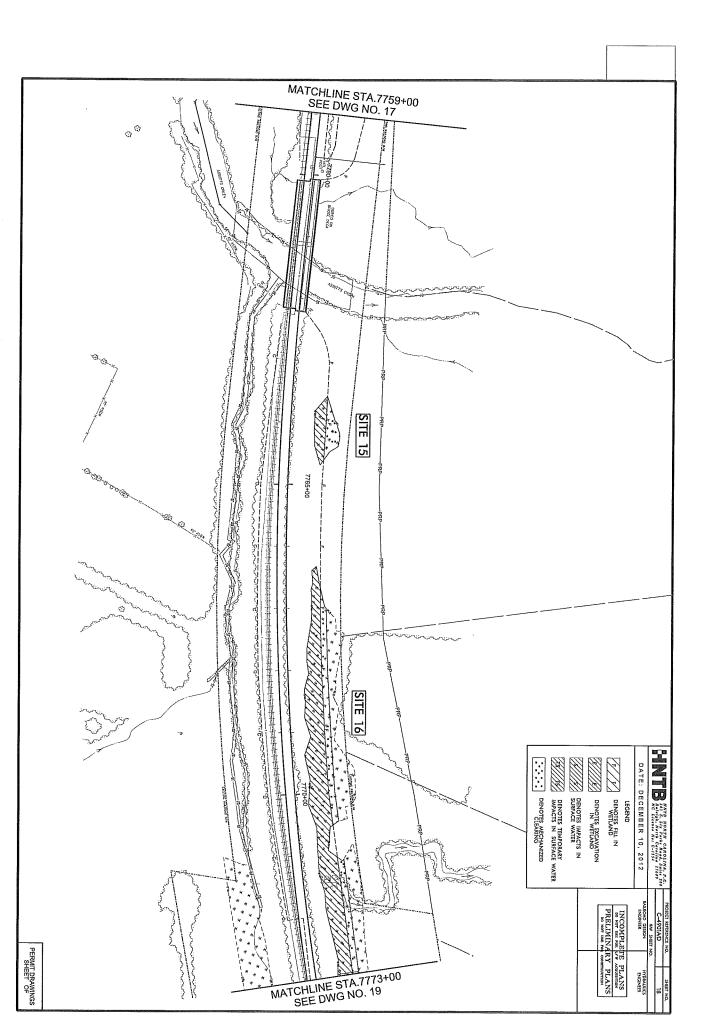


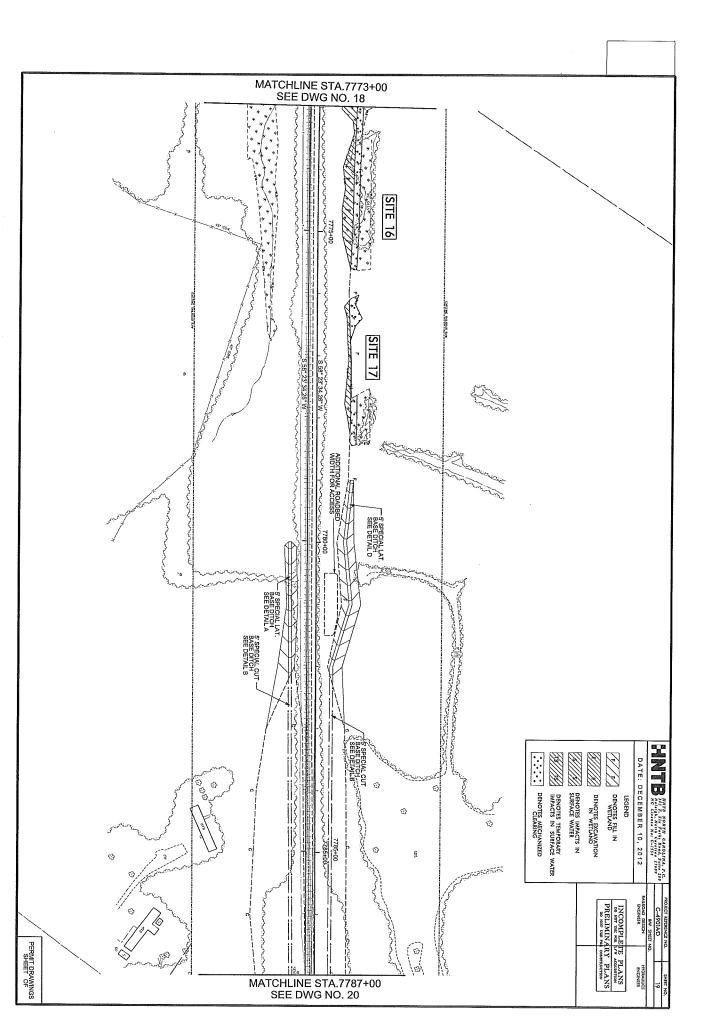


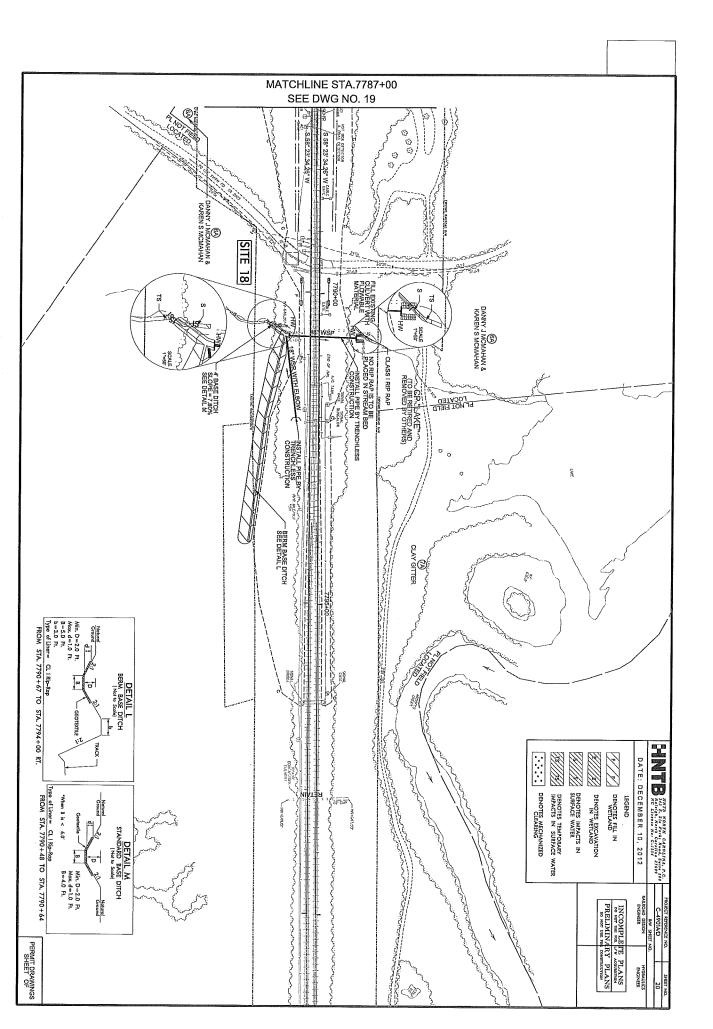












	WSP - W BCCMP -	TOTALS:						18	17	16	15	14	13	12	11	10	9	œ	7	თ	თ	4	ы	22	-	No.	Site			
	WSP - WELDED STEEL PIPE BCCMP - BITUMINOUS COATED CORRUGATED METAL PIPE							7790+66	7776+00 to 7778+50 LT	7766+32 to 7775+62 LT	7763+50 to 7764+67 LT	7745+00	7700+00 to 7701+87 LT	7678+66	7662+50 to 7674+12 RT	7656+00 to 7662+45 RT	7648+60 LT	7635+60 to 7640+75 LT	7624+94 to 7632+34 LT	7620+60	7614+60	7609+12	7597+56	7585+31	7579+43	(From/To)	Station			
								48" WSP	Fill Slope	Fill Slope	Fill Slope	Ditch Excavation	Fill Stope	54" BCCMP	Fill Stope	Fill Slope	Ditch Excavation	Fill Slope	Fill Slope	48" WSP	36" WSP	36" WSP	72" WSP	42" WSP	42" WSP	Size / Type	Structure			
		3.13	-	-	ų	ı	1	1	0.03	0.45	0.04	-	0.01	-	1.98	0.17	1	0.09	0.38	-	,			r		Wetlands (ac)	Fill In	Permanent		
		0.00	-		,	,		•	1	-	4	-	*	1	-	1	-	-	L	-	-	-	-	-	ł	Wetlands (ac)	Fill In	Tomo	ME	
		0.02	-	1	1	ı	1		,	-		-	-	-	0.016	1	,	-		ŧ	1	ſ			-	Wetlands (ac)	in	E constitue	WETLAND IMPACTS	W
		0.84	-	÷	L	1	E	3	0.04	0,18	0.03	•	0.02	a	0.25	0.07	-	0.10	0.15		1	1	1	1		in Wetlands (ac)	in Clearing	Moobook	CTS	WETLAND PERMIT IMPACT
		0.00	-			•		1	-	•	-	•	'n		-			•		4	ł	-	-	s		Wetlands (ac)	in	Hand		RMIT IMP
		0.31	1	-	-	ŧ	-	0.01		,	ı	-	t	0.19	0.04	1	-	-	-	0.01	0.01	0.02	0.01	0.01	0.02	impacts (ac)	Permanent SW	I		ACT SUMMARY
NC D BOW		0.09	,	-	•			0.01	-	-	1	0.01	1	ı	ı	-	0.01	ł	•	0.01	0.01	0.01	0.01	0.01	0.01	impacts (ac)	SW	Tomo	SURFAC	ARY
NC DEPARTMENT OF TRANSPORTATION DIVISION OF HIGHWAYS BOWERS TO LAKE GRADE SEPARATION AND DOUBLETRACK PROJECT C-4901 A/D		1154	'		-	-	-	57	-	ı		,	1	144	113	-	1	1	'	110	36	220	116	132	226	Permanent (ft)	Impacts	Existing	SURFACE WATER IMPACTS	
ARTMENT OF TRANSPOR DIVISION OF HIGHWAYS IS TO LAKE GRADE SEPA D DOUBLETRACK PROJE C-4901 A/D		222	,	•	8	,	-	16	•	•	-	58	1	10		,	43		1	17	υ	σı	32	10	26	Temp. (ft)	Impacts	Existing	ACTS	
RTATION S ARATION ECT		0	1		1	I	1	t	•		,	ł	ı	-	-	1	ł			'				r	-	Design (ft)	Stream			

0104T_P10c